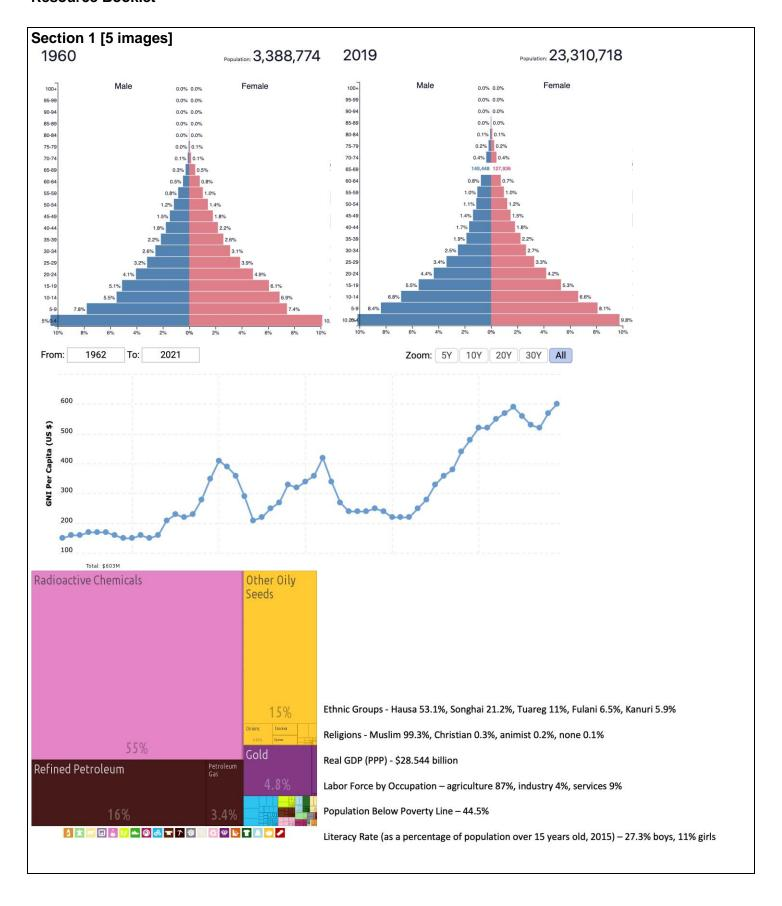
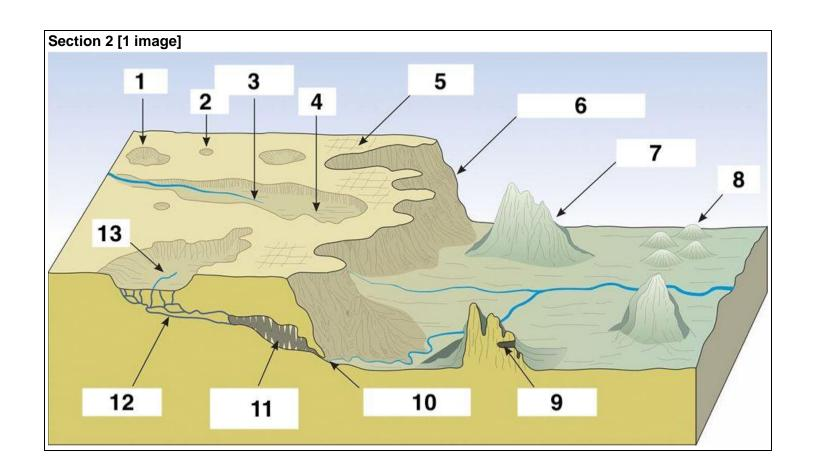
2021 United States Geography Championships - Written Examination Resource Booklet

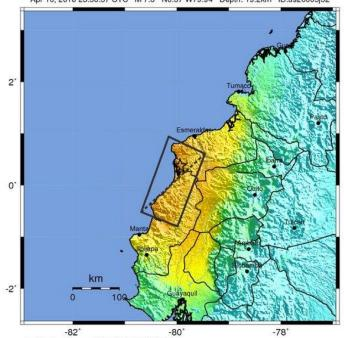




Section 4 [1 image]

USGS ShakeMap : NEAR THE COAST OF ECUADOR

Apr 16, 2016 23:58:37 UTC M 7.8 N0.37 W79.94 Depth: 19.2km ID:us20005j32



Map Version 5 Processed 2016-04-17 03:05:33 UTC

PERCEIVED SHAKING	Not felt	Weak	Light	Moderate	Strong	Very strong	Severe	Violent	Extreme
POTENTIAL DAMAGE	none	none	none	Very light	Light	Moderate	Mod./Heavy	Heavy	Very Heavy
PEAK ACC.(%g)	<0.05	0.3	2.8	6.2	12	22	40	75	>139
PEAK VEL.(cm/s)	<0.02	0.1	1.4	4.7	9.6	20	41	86	>178
INSTRUMENTAL INTENSITY	-1	11-111	IV	V	VI	VII	VIII	1X	X+-

Scale based upon Worden et al. (2012)