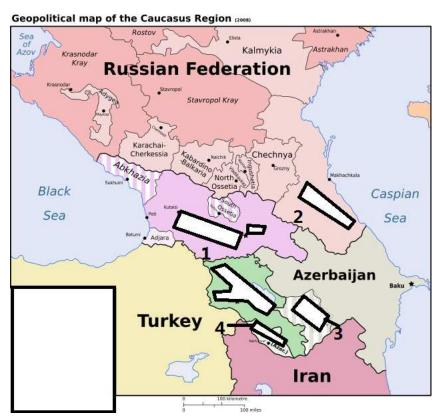

2013 UNITED STATES GEOGRAPHY OLYMPIAD – SHORT ANSWER EXAM

NAME	SCHOOL	DIVISION
	JCIIOOL	D1 V 131 O 1 V



Using the above map of the Caucasus region, name the four numbered countries or territories, or subnational entities. Names of countries or territories have been redacted.

- 1) (i.e. the country in which the Number "1" on the map is inside the borders of)
- 2) (ie. the subnational entity)_____
- 3) (ie. the shaded region whose name is hidden)
- 4) (ie the exclave of Azerbaijan) ______
- 5) What city in this region is hosting the 2014 Winter Olympics?_____



6) Shown is the famous 1960 eruption of what American voicano:
7) In what mountain range is this volcano located?
8) Much of the damage was caused by volcanically-created mudflows known as
9) What type of volcano was it?
10) What is the name of the region of the world most susceptible to volcanic activity,
that also includes Mt. Pinatubo and Chimborazo?



11) Snown is a factory in	, a Chinese city directly bordering
on Hong Kong. It has been the site of rapidly-	growing foreign investment in the last
decade.	
12) The Chinese government has designated a	areas such as the one shown above as
, desi	gned to spur industrial development with
more free-market oriented economic policies.	
13) Hong Kong, South Korea, Singapore, and	Taiwan are collectively known as the
for their	quick economic advancement.
14) The above city is located in	province near the Pearl River Delta.
15) Also in the Pearl River Delta is Macau, a fo	rmer colony of
that is now a special administrative region of 0	China.

- A) Constitutional monarchy with parliamentary democracy
- B) Colloquially known as "Europe's last dictatorship" led by Alexander Lukashenko
- C) Directorial federal republic (with elements of direct democracy)
- D) Absolute elective theocracy

Given the Europear	n country, matc	h it with the ab	ove style of go	overnment.	Some
answer(s) may be u	used twice. (Just	write the letter	r that appears	next to the	answer)

16) Vatican City:	
•	
17) Sweden:	
-	
18) Switzerland:	
19) The United Kingdom:	
_	
20) Belarus:	



21) The map shown details the approximate current distribution in Eurasia of languages
from the language family.
22) Name the primary language spoken in Southeastern Turkey that is from this
family
23) Name the language isolate native to Northern Spain and Southwestern France that
is NOT from this family
24) Which language, spoken in Sri Lanka, is the southernmost language depicted on the
map? We need the specific language, not its subfamily (which is actually what is shown)
25) Which extinct branch of this language family was spoken in Western China, and is
attested by manuscripts from the 6th-8th centuries CE?

- Congo River
- Limpopo RiverOkavango River
- Orange RiverZambezi River

Answer the following questions with	one or more	of the above	Southern	African	rivers
Rivers may be used twice.					

26) Which of the above flow into the Atlantic Ocean?			
27) Which of the above do not flow into an oc	ean?		
28) The	runs along the border between		
Namibia and South Africa			
29)	has the largest drainage basin in Africa		
30) Which of the above flow through or along	the border of Mozambique?		



31) Pictured is Transmilenio, a form of what three-word	d form of transit that emphasizes
dedicated lanes, high-quality stations, and system bran	nding
32) Transmilenio is located in Bogota, South America's	2 nd largest city after
33) Transmilenio was inspired by the first system of its	type, built in Curitiba, the eighth-
largest city in, a country that	also includes Bahia and a city
planned by Oscar Niemeyer and Lucio Costa.	
34) Colombia's border with Panama includes the nearly	y-impassable landform known as
the (two word name)	Hint: a city that shares its
name with one of these words was the namesake of a	Scottish colonization scheme.
35) Bogota is in the drainage basin of the	River, named for a
Biblical woman. It is the principal river of Colombia.	



36) Shown are Frances McDormand and Matt Damon in the 2012 film *Promised Land*.

The film centered around the controversy over what geological extraction technique, which uses high pressured water to extract hydrocarbons from rocks?

37) That technique is used in conjunction with what sedimentary rock, found throughout much of the northern USA? _______

38 and 39) The Williston Basin is the site of the ______ Formation, whose exploitation has led to the state of ______ having the lowest unemployment rate in the USA as of April 2013?

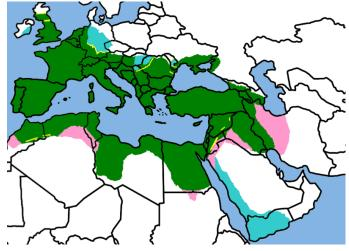
40) What other area of marine sedimentary rock, centered in New York, Pennsylvania, Ohio, and West Virginia contains large natural gas deposits, and is named for a small

town in upstate New York? _____



41) The image shown depicts tanks fighting in what largest tank battle in history, named for a city in southern Russia?_____

42) The above battle was fought after the USSR had defeated the Germans in a different massive 1942 battle on the banks of what longest river in Europe? ______



43) The green area on this map corresponds to the lands controlled by what empire at its height?

44) What was that empire's name for its province that corresponds to


modern-day Portugal, also the name of a famous ship?

45) Cilicia and Galatia were divisions of that empire that encompassed territory now in what modern-day country?


You didn't expect to get through this exam without identifying some flags, did you?

Identify the following five flags:


46) Even though this exam is printed in black and white, that shouldn't be a problem for you to identify this nation's flag shown here - the only national flag that is not a quadrilateral.



47) This flag IS as shown, since it's the black and white flag of what region in France home to a Celtic language speaking population?




48) Which US state flag, shown here, (its colors are red, white, and blue) is the only current US state flag to contain the Union



Jack? _____



49) The flag of what organization is shown here?



50) What national flag is shown here? In actuality, its only two colors are white and red.

The following questions are tiebreakers. Please answer all questions.

1) The Workers' Youth League of	st	ill owns the now-infamous
Utøya Island.		
2)'s Line along wit	h Lydekker's line, sen	ve as boundaries between
the distinct fauna of Asia and Australia.		
3) Hills shaped like inverted spoons kno	wn as	are left behind
after glacial recession.		
4) The Chari River provides 90% of the v	vater to	, an endorheic
African lake.		
5) is a Scottis	sh term used to refer	to coastal waters such as
Solway and Tay in the British Isles.		
6) Abyei is a disputed territory on the no	orthern edge of the n	ation
of		
7) The Southern Hemisphere city of Free	nantle, at the mouth	of the Swan River, is the
main port for the nearby larger city of _		·
8) In his once influential paper "The Geo	ographical Pivot of Hi	story,"
put forth the He	eartland Theory, the i	dea that control of Russia
and central Asia was significant in world	l dominance.	

9) The harsh 2009-2010 winter	in Europe was in part caused by an El Nino and in part by
the	, a phenomenon created by changes in
the differences of atmospheric	pressure and locations of the Icelandic highs and Azores
lows.	
10) Summerside is the largest c	ity on the western half of
It is located about 15 miles fron	n the Confederation Bridge.
11) Outside of Virginia, the only	true independent cities in the lower 48 United States
(cities that are not a part of any	county or parish) are Carson City, Nevada, St. Louis,
Missouri, and	, built at the mouth of the Patapsco River.
12) The city of Port of Spain lies	on the, the gulf
separating its island from the m	nainland.
13) The extinction of non-avian	dinosaurs is often posited to be created in the same
event as the	Crater, located on the Yucatan Peninsula.
14) Controversy still exists over	Los Angeles' 1913 diversion of water away from
	turning it into a mostly-dry salt flat.
15) The	mountains form the southern border of the Tarim
Basin and the northern edge of	the Tibetan plateau

YOU HAVE REACHED THE END OF THE EXAM. PLEASE MAKE SURE YOUR NAME, SCHOOL, AND DIVISON (Varsity or JV) ARE ON THE FRONT PAGE BEFORE YOU HAND IT IN!!!